Public Workshop

Novak Drive Connector Study

Blue Ridge CTC Technology Center, Room TO4 June 27, 2017 6:00 – 8:00 p.m.

The West Virginia Department of Transportation, Division of Highways (WVDOH), in conjunction with the Hagerstown / Eastern Panhandle Metropolitan Planning Organization (HEPMPO) is holding an informational public workshop concerning the Novak Drive Connector Study in Berkeley County, West Virginia.

This is a preliminary planning-level workshop through which WVDOH, HEPMPO and the Consultant Team will present information and seek public input regarding the need for a new access road between WV 9 and Novak Drive.

No formal presentation will be made during this evening's workshop. Information identifying the study area, study goals and objectives, traffic and crash analysis results, and the preliminary alternative corridors will be displayed for discussion. Written comments will be accepted during tonight's meeting or can be mailed to the address below by July 28, 2017. A comment sheet is attached for your convenience.

Individuals can also provide input through an online survey located at <u>https://novak.metroquest.com</u> until July 12th.

Those wishing to file written comments may send them to: Elwood Penn West Virginia Department of Highways, Planning Division Building Five, Room A-450 1900 Kanawha Blvd East Charleston, WV 25305-0430

Novak Drive Connector Study



Public Workshop June 27, 2017

Goals and Objectives

Mobility Goal: Improve access between WV 9 and the airport area / I-81 while alleviating congestion on area roadways.

Objectives include:

- Reduce traffic on WV 45 by providing an alternate access to I-81
- Provide additional access to the Tabler Station area
- Improve multimodal connectivity by facilitating improved transit service, bicycle/ pedestrian accommodations and access to the Eastern West Virginia Regional Airport

Safety Goal: Improve the level of safety for motorists in the study area.

Objectives include:

- Reduce truck traffic along WV 45 and other major arterials by providing an alternate route
- Divert traffic away from or make improvements to high crash locations
- Improve bicycle / pedestrian safety by providing appropriate accommodations

Economic Development Goal: Support planned development and promote future growth in the area.

Objectives include:

- Provide additional access to the Tabler Station area
- Promote growth in downtown Martinsburg through congestion relief on WV 45 and highway signage for downtown Martinsburg
- Promote freight growth by providing improved access to I-81

Environmental Goal: Protect and preserve the environment in the study area.

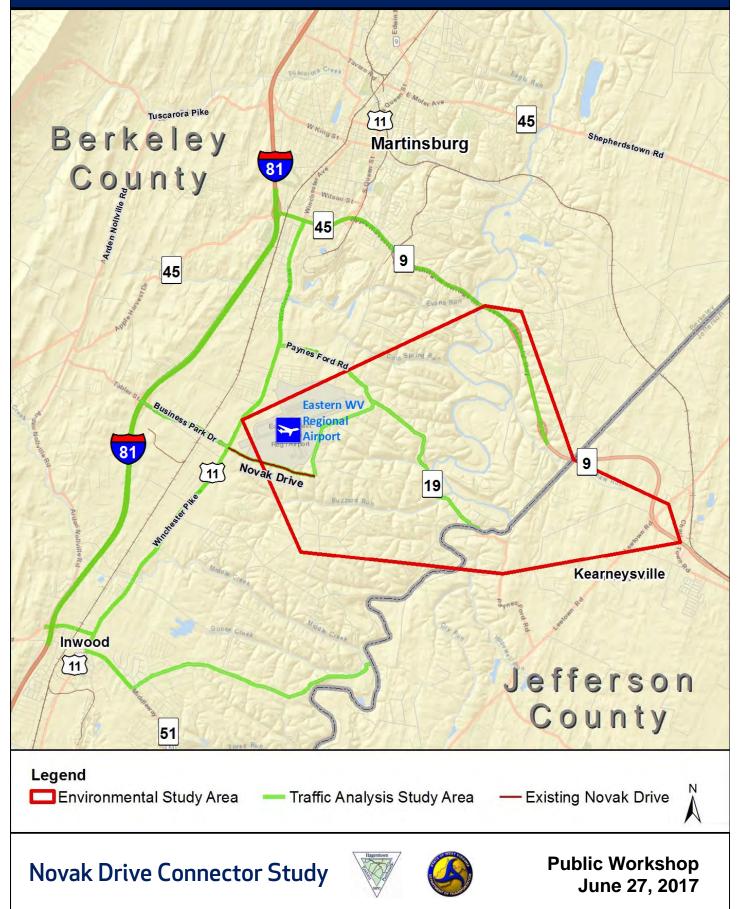
Objectives include:

- Minimize impacts to the Opequon Creek and other environmental and cultural resources
- Preserve the rural character of the area by appropriately controlling access
- Minimize noise impacts by avoiding sensitive locations
- Improve air quality by reducing traffic congestion

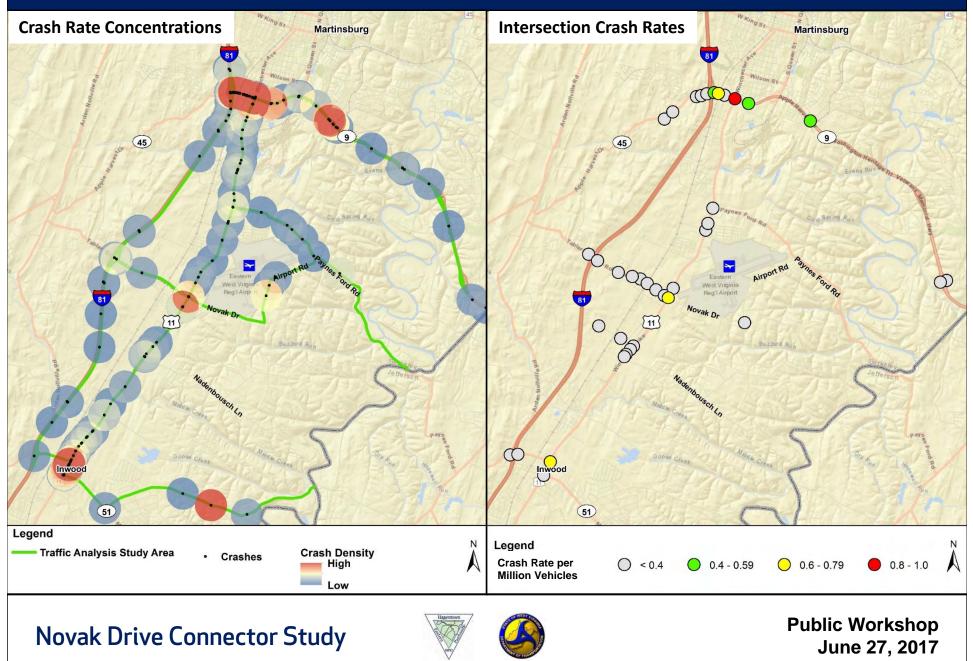
Novak Drive Connector Study



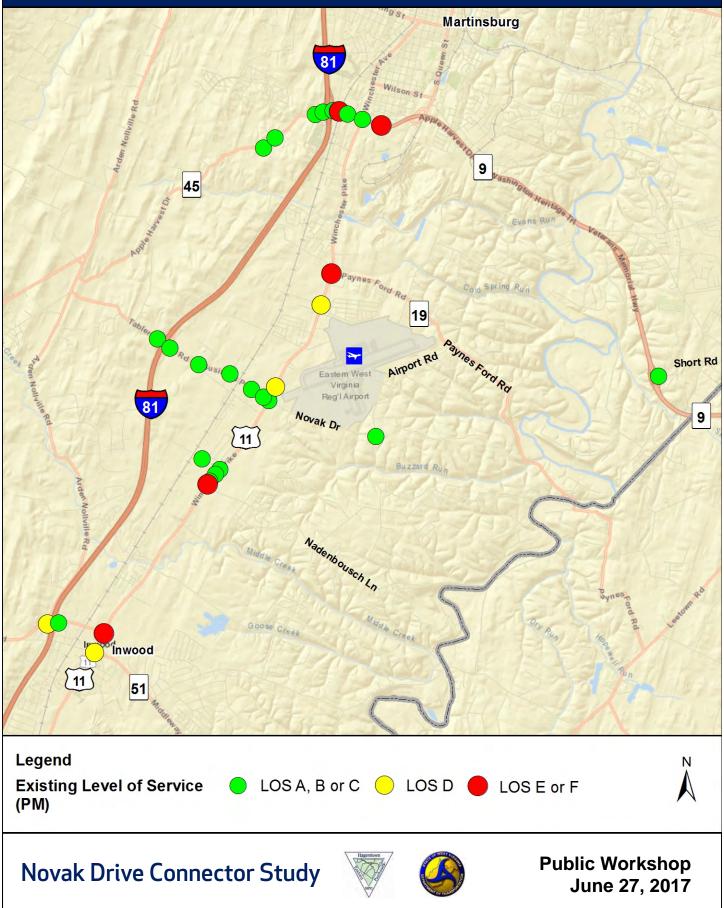
Environmental and Traffic Analysis Study Areas



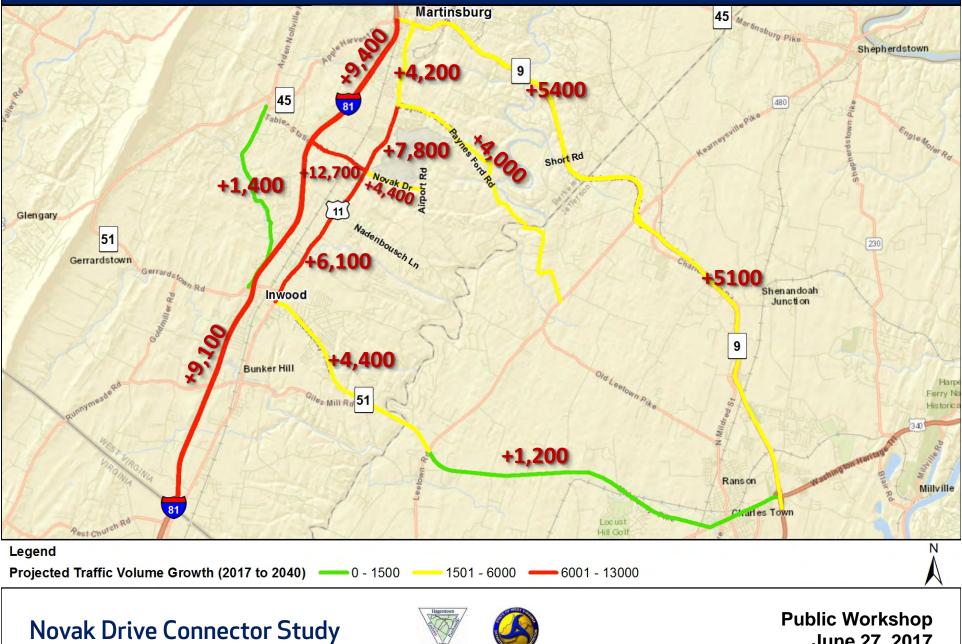
Crash Analysis



Existing Traffic Analysis

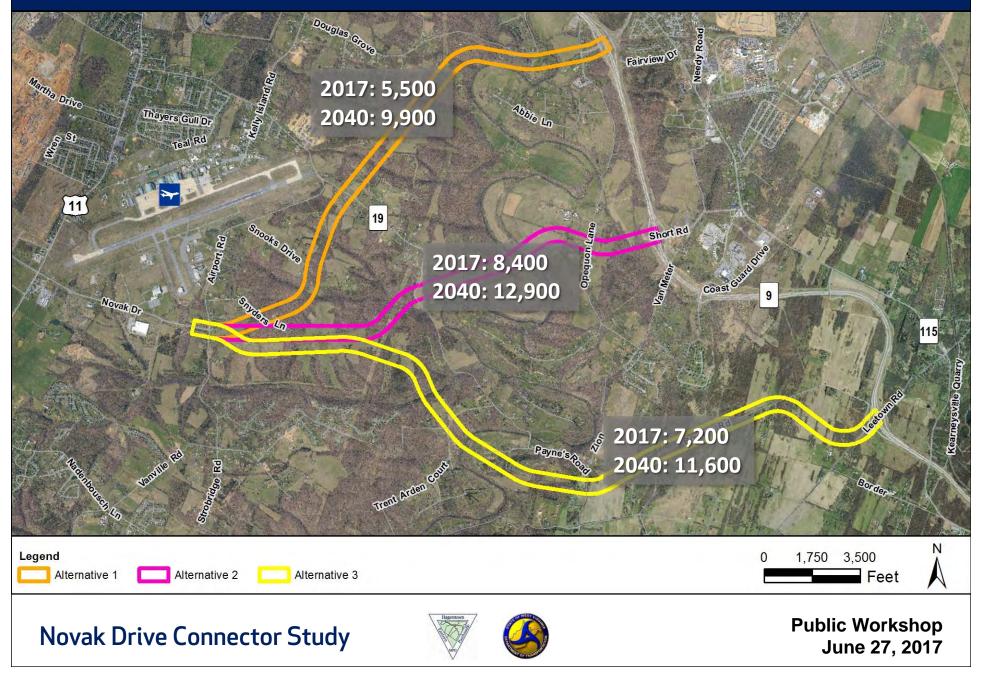


Projected Daily Traffic Volume Growth (2017 to 2040)

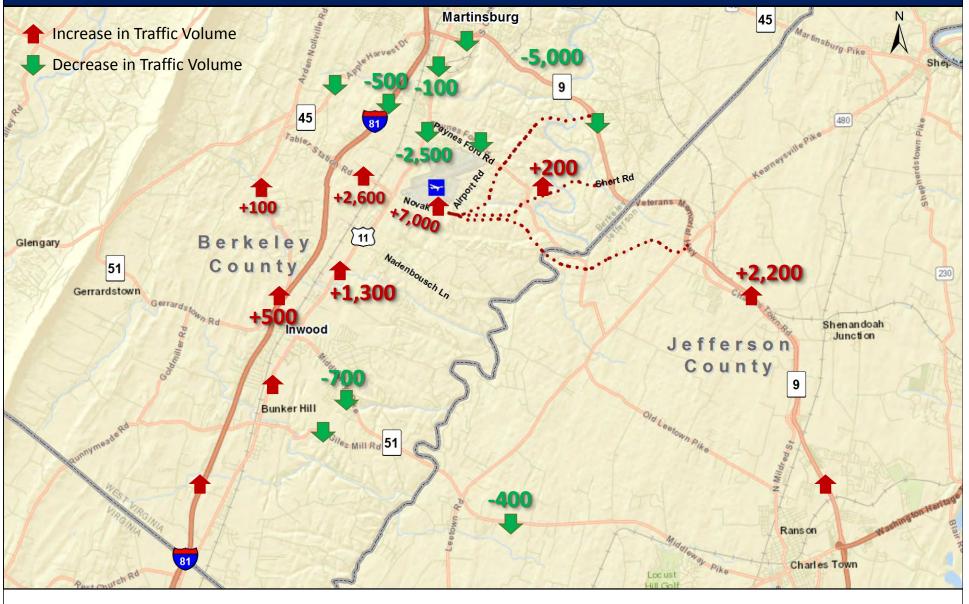


June 27, 2017

Projected Daily Traffic Volumes From Travel Model



2040 Daily Diversions Due To Novak Drive Extension

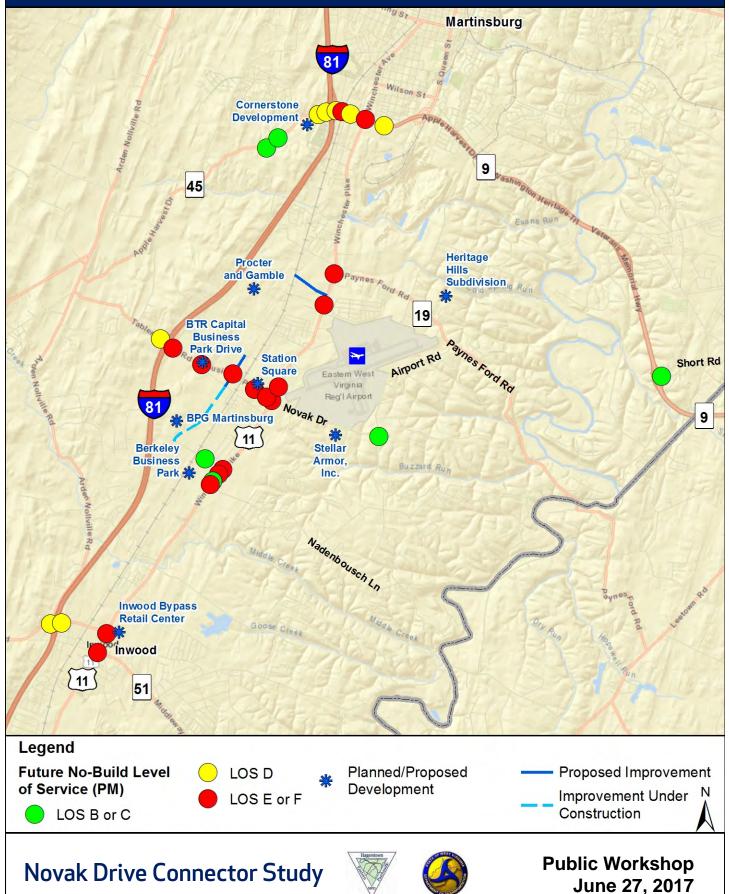


Novak Drive Connector Study

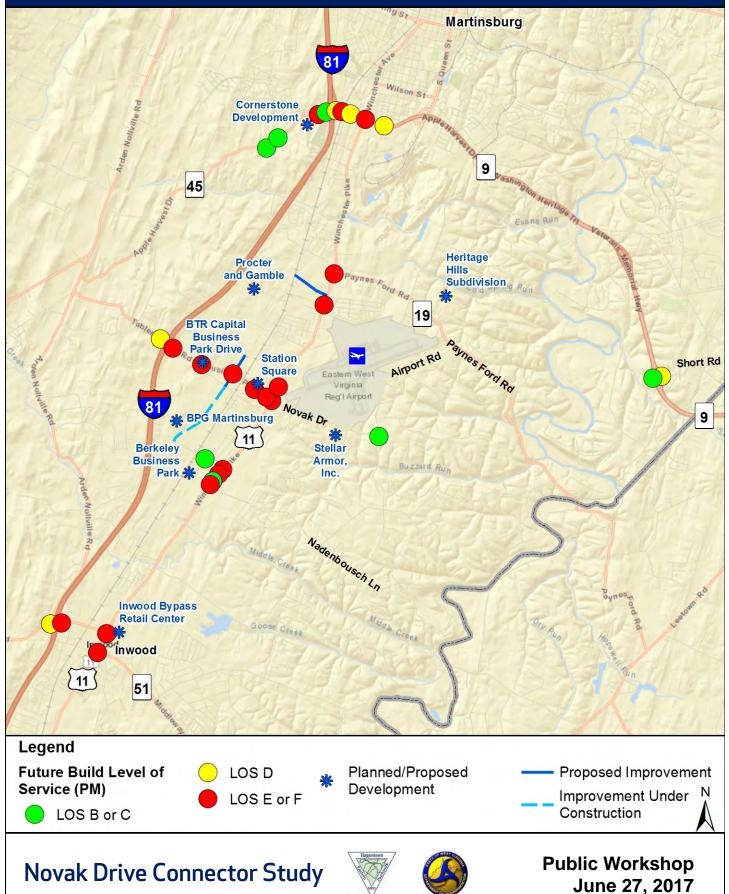


Public Workshop June 27, 2017

Future (2040) No-Build Traffic Analysis



Future (2040) Build Traffic Analysis



Preliminary Alternative Corridors

No Build Alternative: The No Build Alternative assumes that a new road connection between Novak Drive and WV 9 would not be constructed and serves as a baseline against which the other alternatives can be compared. Improvements would focus on addressing traffic congestion at key intersections within the study corridor including Novak Drive and US 11.

Alternative 1: Alternative 1 is a new roadway connection from Novak Drive to WV 9 at the existing Opequon Lane / Baker Heights interchange. The alignment is approximately 5.0 miles long, extending northeast from Novak Drive to the existing WV 9 Opequon Lane interchange with a bridge over the Opequon Creek and atgrade intersections with major roadways while minimizing conflicts with environmental and historic resources to the extent possible.

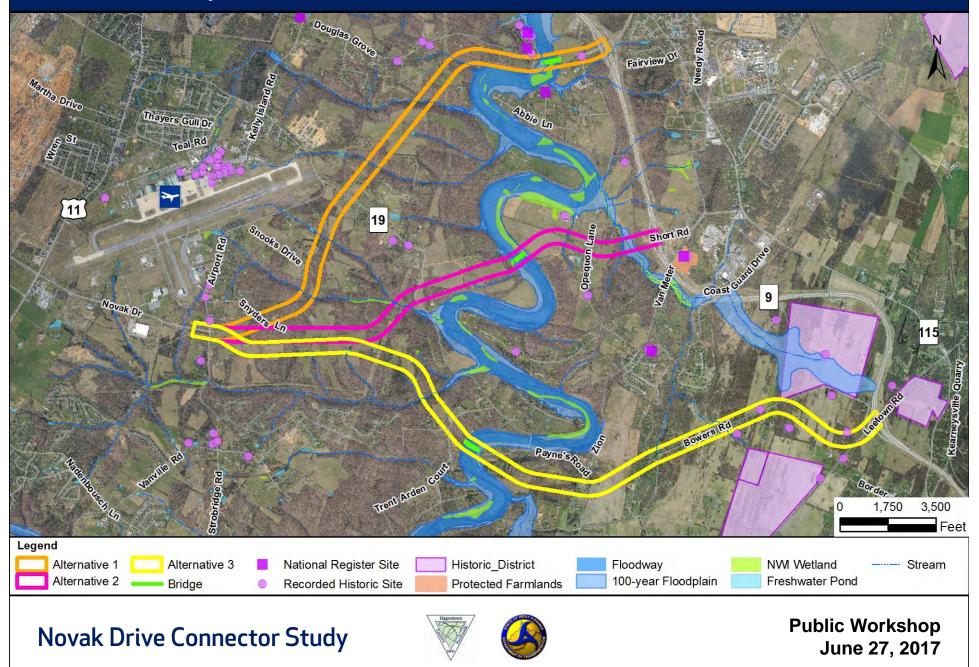
Alternative 2: Alternative 2 is a new roadway connection from Novak Drive to WV 9 at the existing Short Road interchange. The alignment is approximately 3.4 miles long, extending east from Novak Drive to the existing WV 9 Short Road interchange with a bridge over the Opequon Creek and at-grade intersections with major roadways while minimizing conflicts with environmental and historic resources to the extent possible.

Alternative 3: Alternative 3 is a new roadway connection from Novak Drive to WV 9 at the existing Kearneysville / Leetown interchange. The alignment is approximately 5.4 miles long, extending southeast from Novak Drive to the existing WV 9 Kearneysville interchange with a bridge over the Opequon Creek, at-grade intersections with major roadways and upgrade of Bowers Road while minimizing conflicts with environmental and historic resources to the extent possible.

Novak Drive Connector Study



Preliminary Alternative Corridors



Comment Form

The West Virginia Department of Highways (WVDOH) and the Hagerstown / Eastern Panhandle Metropolitan Planning Organization (HEPMPO) encourage you to submit comments and provide your feedback regarding the Novak Drive Connector Study. Please submit your comments at today's meeting or by mailing to the address on the other side.

Contact Information (optional):	Date:
Name	
Organization	
Address	
City, State, Zip	
Comment:	

Completed Comment Forms may be mailed to the following address.

Novak Drive Connector Study



Public Workshop June 27, 2017

(Fold)-----(Fold)-----(Fold)

WEST VIRGINIA DEPARTMENT OF HIGHWAYS c/o ELWOOD PENN BUILDING FIVE, ROOM A-450 1900 KANAWHA BLVD EAST CHARLESTON, WV 25305-0430